

#### FOR IMMEDIATE RELEASE

Aton drills high grade sulphide mineralisation at Rodruin, with 39.4 g/t gold and 261.7 g/t silver over 9.9 metres, within an overall intersection of 88.6 metres grading 5.76 g/t gold, 42.0 g/t silver, 0.31% copper and 2.40% zinc

Vancouver, May 10, 2022: Aton Resources Inc. (AAN: TSX-V) ("Aton" or the "Company") is very pleased to update investors on the latest assay results from the Phase 2 diamond drilling programme at its advanced Rodruin gold exploration project. Rodruin is located in the Company's 100% owned Abu Marawat Concession ("Abu Marawat" or the "Concession"), in the Eastern Desert of Egypt.

# **Highlights:**

- Diamond drilling is ongoing at Rodruin, with 35 drill holes now having been completed to date, ROD-048 and ROD-051 to ROD-084, for a total of 3,862 metres;
- Drill holes ROD-048, ROD-070, and ROD-071 were drilled to test for potential deep sulphide mineralisation to the north of the Aladdin's Hill zone;
- Drill hole ROD-071 returned a mineralised intersection grading 5.76 g/t Au, 42.0 g/t Ag, 0.31% Cu and 2.40% Zn over 88.6m, from 117.2m down hole depth, which included a very high grade zone grading 39.4 g/t Au, 261.7 g/t Ag, 0.84% Cu and 3.55% Zn over 9.9m;
- The Au-Ag-Cu-Zn sulphide mineralisation in hole ROD-071 is hosted within heavily siliceous and phyllic altered tuffogenic sediments;
- Other drill holes also returned significant mineralised intersections including 17.1m grading 1.07 g/t Au and 15.7 g/t Ag (hole ROD-048), and 5.7m grading 4.21 g/t Au and 14.6 g/t Ag (hole ROD-070);
- These latest results indicate the potential for the development of significant high grade polymetallic sulphide gold resources at Rodruin.

"To say that we are happy with these latest drilling results from Rodruin would frankly be a bit of an understatement" said Tonno Vahk, Interim CEO. "The sulphide intersection from hole ROD-071 is by some distance the best intersection Aton has ever drilled in Egypt, and is hugely encouraging for the deeper sulphide potential at Rodruin. The mineralisation is hosted in very strongly altered sediments, associated with significant copper and zinc sulphides, and appears to be the fresh unweathered precursor to the high grade mineralisation that we intersected in the discovery hole ROP-003 at Aladdin's Hill in 2018. Everything that we are seeing is backing up our long held belief that the Rodruin deposit comprises zones of bulk mineralisation, containing discrete very high grade zones. There are at least two distinct mineralisation styles at Rodruin – the first hosted in sulphidic carbonates, which weather to gossans, and a second style of coarse gold bearing mineralisation hosted in heavily altered sediments. The identification of high grade primary sulphide-rich altered sediment hosted mineralisation at depth is very important, and indicates the potential for Rodruin to become a really significant sized deposit. The mineralisation at Rodruin is rather unusual, but its association with silver, zinc and copper indicates a polymetallic association that is similar to what we see at the Abu Marawat and Hamama deposits, and it is our belief that while apparently quite different, these three deposits are all genetically related. Rodruin is clearly structurally complex, but we are very much moving in the right direction with the identification of the high grade sulphide mineralisation, and we also continue to be very encouraged by the identification of coarse visible gold in holes which we are currently drilling at Aladdin's Hill."

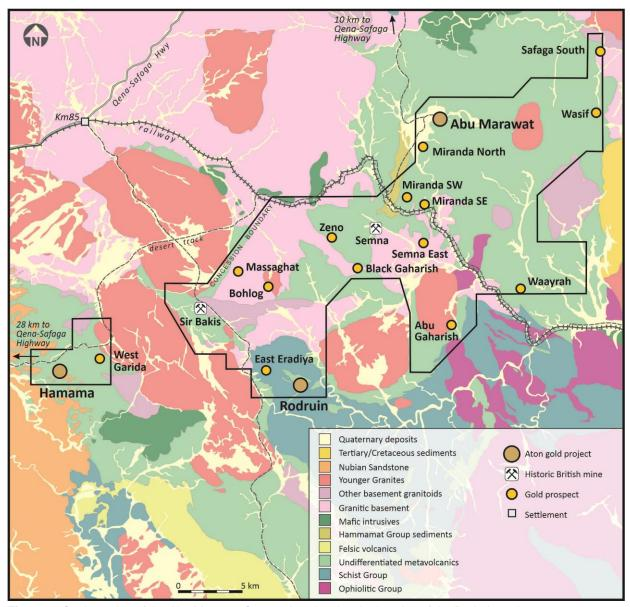


Figure 1: Geology plan of the Abu Marawat Concession showing the location of the Rodruin project

## Rodruin diamond drilling programme

The Rodruin prospect was discovered in December 2017 by Aton geologists (see news release dated December 14, 2017), and is located approximately 18km east of the Company's Hamama West mineral deposit (Figure 1). During 2018 Aton constructed a *c.* 4.5km access road to the prospect, and undertook a highly successful 50 hole Phase 1 reverse circulation percussion ("RC") drilling programme at Rodruin, which returned numerous mineralised intersections including 36m grading 12.47 g/t Au and 9.3 g/t Ag, from 5m downhole depth (hole ROP-003, see news release dated October 1, 2018).

The Phase 2 diamond drilling programme at Rodruin commenced in late November 2021, and results reported to date include 48.0m grading 1.97 g/t Au and 5.3 g/t Ag, from 27.0m, in hole ROD-052 (see news release dated January 25, 2022), and 88.25m grading 1.74 g/t Au and 9.7 g/t Ag, from 25.75m, in hole ROD-055 (see news release dated March 1, 2022).

After the completion of hole ROD-069 the drill rig was converted over to its standard steep hole configuration, and holes ROD-070 and ROD-071 (Figure 2) were drilled to follow up on the primary carbonate-hosted mineralisation intersected in RC hole ROP-050 (61m grading 1.55 g/t Au and 8.9 g/t Ag, from 111m, see news release dated January 29, 2019). Additionally, the vertical RC hole ROP-048 was re-entered and deepened, and re-numbered as hole ROD-048. Collar and survey details of these holes are provided in Table 1.

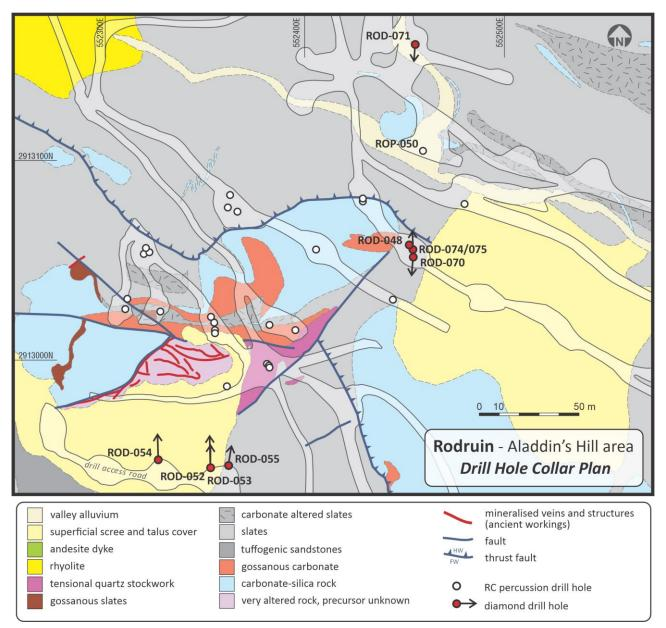


Figure 2: Drill hole collar location plan, showing holes ROD-048, ROD-070 and ROD-071

Collar co-ordinates 1			Din 2	Grid	EOH	0	
Х	Y	Z	Dib -	azimuth <sup>2</sup>	depth (m)	Comments	
552453	2913057	748	-88.1	125.0	219.60	Re-entry of RC hole ROP-048	
552454	2913051	748	-55.4	183.8	177.20	Aladdin's Hill North sulphides	
552455	2913158	740	-68.0	188.0	246.40	Aladdin's Hill North sulphides	
	<b>X</b> 552453 552454	X         Y           552453         2913057           552454         2913051	X         Y         Z           552453         2913057         748           552454         2913051         748	X         Y         Z           552453         2913057         748         -88.1           552454         2913051         748         -55.4	X         Y         Z         Dip <sup>2</sup> azimuth <sup>2</sup> 552453         2913057         748         -88.1         125.0           552454         2913051         748         -55.4         183.8	X         Y         Z         Dip 2 azimuth 2 depth (m)         Grid azimuth 2 depth (m)           552453         2913057         748         -88.1         125.0         219.60           552454         2913051         748         -55.4         183.8         177.20	

### Notes:

- 1) Collar co-ordinates as laid out using handheld GPS
- 2) Collar surveys of drill holes undertaken at c. 5-6m depth, using Reflex EZ-Trac survey tool
- 8) All co-ordinates are UTM (WGS84) Zone 36R

Table 1: Collar details of diamond drill holes ROD-048, ROD-070, and ROD-071

## **Discussion of results**

All 3 drillholes were drilled on the north-south 552450E section at Rodruin (Figure 3). Hole ROD-070 was drilled to test above the mineralised carbonate intercepted in RC hole ROP-050, whereas holes ROP-048 and ROD-071 were designed to test under this zone. Hole ROD-074 and ROD-075 have also been subsequently completed on this section, and assay results from these 2 holes are pending. Hole ROD-048 intersected a

wide zone of heavily sulphidic carbonate, similar to that identified in RC hole ROP-050, whereas neither ROD-070 nor ROD-071 intersected this carbonate unit. ROD-071 intersected wide zones of heavily quartz-sericite-pyrite ("phyllic") altered rocks (Figure 3).

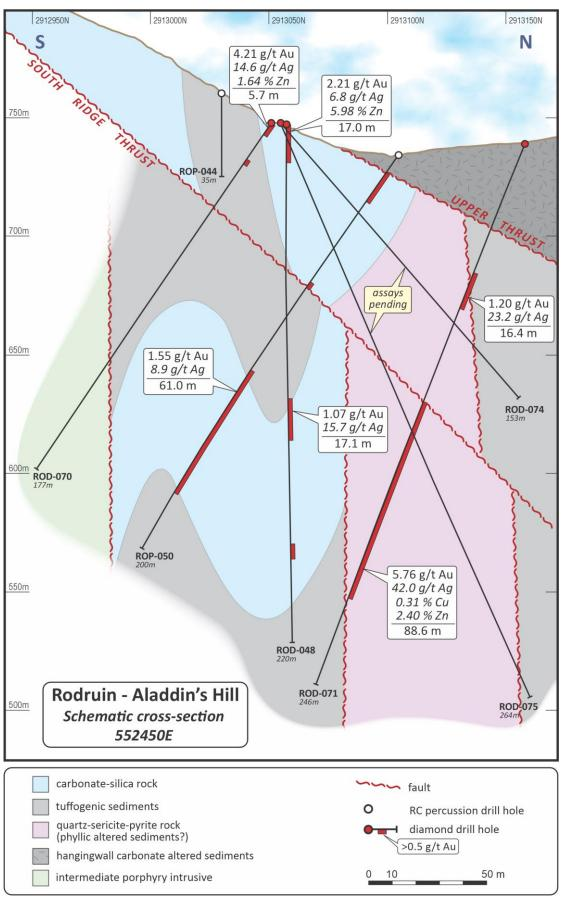


Figure 3: Schematic cross-section – 552450E

Holes ROD-048 and ROD-070 intersected carbonate-hosted gold-silver-zinc oxide mineralisation from surface, with ROD-048 also intersecting deeper carbonate-hosted mineralisation at depth. Hole ROD-071 returned a long gold-silver-copper-zinc intersection associated with heavily sulphidic and silicified phyllic altered sediments. Details of intersections are provided in Table 2.

Hole ID	Intersection (m) <sup>1</sup>			Au	Ag	Cu	Pb	Zn	Comments	
	From	То	Interval	(g/t)	(g/t)	(%)	(%)	(%)	Comments	
	0.0 <sup>2</sup>	17.0	17.0	2.21	6.8	0.43	-	5.98	Re-entry of RC hole	
ROD-048	48.0	53.0	5.0	0.78	2.8	0.02	-	0.26	ROP-048, coring started at 65.5m	
	116.7	133.8	17.1	1.07	15.7	0.01	0.03	0.33	at 05.5III	
	178.8	183.9	5.1	0.64	22.2	0.83	0.03	7.45		
DOD 070	0.00	5.7	5.7	4.21	14.6	0.11	0.07	1.64		
ROD-070	18.4	20.6	2.2	3.35	8.5	0.03	0.14	0.96		
ROD-071	58.9	75.3	16.4	1.20	23.2	0.03	0.10	0.09		
	117.2	205.8	88.6	5.76	42.0	0.31	0.03	2.40		
incl.	138.1	148.0	9.9	39.40	261.7	0.84	0.02	3.55		

Notes:

Table 2: Mineralised intersections from diamond drill holes ROD-048, ROD-070, and ROD-071

### **ROD-071**

Hole ROD-071 returned an intersection of **88.6m grading 5.76 g/t Au**, **42.0 g/t Ag**, **0.31% Cu and 2.40% Zn** from 117.2m depth, including a bonanza grade interval from 138.1m, grading **39.4 g/t Au**, **261.7 g/t Ag**, **0.84% Cu and 3.55% Zn over 9.9m**. All the assays from this intersection are provided in Appendix A. This polymetallic mineralisation is associated with a unit of dark grey, highly altered and siliceous rock, consisting primarily of quartz, sericite and sulphide and sulphosalt minerals. All original texture in the rock has been destroyed, but this unit is interpreted as consisting of very heavily altered sedimentary rocks. The mineralised interval is not believed to represent true thickness, but the orientation of the mineralised zone is not yet determined.

The mineralised interval is strongly sulphidic, carrying approximately 10% pyrite, and up to 20% very pale grey sphalerite in places, with locally very high concentrations (Figure 4). The highest bonanza grade intersection is notably elevated in both copper and zinc (Appendix A), and there appears to be a good correlation between copper with the highest grades of gold (up to 140.5 g/t, between 140.1-142.1m) and silver (up to 1105 g/t, over the same interval). It is noted that the strongest gold mineralisation appears to be associated with an increase in the level of silicification of the rock, as well as copper. It is also noted that coarse visible gold is typically associated with copper and lead/arsenic oxide minerals from the near-surface Aladdin's Hill zone in drill core and outcrop, eg. in hole ROD-055 (see news release dated March 1, 2022).

The heavily phyllic altered unit that hosts the mineralised intersection is fault-bounded to both the south and the north, and also above by the South Ridge Thrust ("SRT"), a prominent structural feature which outcrops along the south side of the South Ridge and which dips to the north at about 40°. Hole ROD-071 intersected a separate sequence of heavily foliated quartz-sericite-pyrite rock above the SRT, which also returned a mineralised intersection grading 1.20 g/t Au and 23.2 g/t Ag over 16.4m, from 58.9m down hole on its northern faulted margin.

## **ROD-048 and ROD-070**

Both holes ROD-048 and ROD-070 intersected gold-silver-zinc mineralisation immediately from surface, with ROD-048 returning 2.21 g/t Ag, 6.8 g/t Ag and 5.98% Zn over 17m (see news release dated January 29, 2019), and ROD-070 returning 4.21 g/t Ag, 14.6 g/t Ag and 1.64% Zn over 5.7m, in gossanous carbonate host rocks. Hole ROD-070 passed into unmineralised sediments above and below the SRT, and did not intersect further mineralisation below 20m depth. Hole ROD-048 also intersected several deeper zones of mineralisation

<sup>1)</sup> Intersections calculated at a nominal cutoff grade of 0.3 g/t Au in runs of continuous mineralisation

<sup>2)</sup> Intersection previously reported – see news release dated January 29, 2019

including 1.07 g/t Au and 15.7 g/t Ag over 17.1m, from 116.7m downhole depth, in a sulphide-rich carbonate-silica-talc unit.



**Figure 4:** ROD-071 drill core from 138.02-143.46m (note the chalcopyrite at approximately 140.3m, and the network veins of pale grey sphalerite, prominent at about 138.4 and 141.0m)

## **Discussion**

The sulphide mineralisation intersected in hole ROD-071 appears to be the primary sulphide equivalent of the block of fault-bounded coarse gold bearing oxide mineralisation seen at Aladdin's Hill. The deep sulphide mineralisation intersected in ROD-071 is hosted within a fault-bounded block of highly siliceous and altered

rock, which is apparently bounded above by the SRT. This block is open at depth and along strike, and is effectively 'blind' as it is located directly under both the SRT and Upper Thrust ("UT") structures (Figure 3). These blocks of heavily phyllic altered rocks, and the associated polymetallic mineralisation, are interpreted as being fault-bounded and controlled.

The regional stratigraphy consists of a sequence of predominantly tuffogenic sedimentary rocks (slates and tuffogenic sandstones), and carbonate-silica-sulphide(±talc) rocks, of undetermined origin, which host much of the gossanous mineralisation that outcrops over wide areas of the South Ridge at Rodruin. Mapping of this stratigraphy indicates that it has been heavily folded and faulted, as well as being cut by at least 2 shallow north-dipping structures – the SRT and the UT. The UT, which is roughly parallel to and controls the mountain slope on the northern flank of the South Ridge (Figure 3), appears to be a significant structure, and outcrops to the northwest of and bounds the main mineralised area at Rodruin. Its hangingwall sequence appears to consist predominantly of a series of unmineralised carbonate altered sediments. It is likely that the mineralised sequence in the footwall of the UT, which is exposed at surface on the South Ridge at Rodruin, continues to the northwest, and could be continuous at very shallow depths beneath the hangingwall sequence of rocks above the UT.

Aton believes that there is potential to identify very significant volumes of additional mineralisation at Rodruin, as the current drilling continues to indicate that it is effectively open in all directions, at depth and along strike, as well as there being potential for further blind mineralisation under the UT. The identification of the high grade primary polymetallic sulphide mineralisation associated with the phyllic altered sediments at depth is particularly significant.

The current diamond drilling programme at Rodruin was designed with the objective of testing and quantifying the potential near surface open pittable resources at Rodruin, as well as testing the deeper primary mineralisation identified during the Phase 1 RC drilling programme. The original programme has now been extended beyond its original planned meterage. Additional drilling (holes ROD-074 and ROD-075, Figure 3) has intersected further Cu-Zn sulphide mineralisation at depth, and Aton will continue to release new drill results as the assays become available.

# Sample processing and analytical procedures

Drill core was logged by Aton geologists, and marked up for cutting and sampling at the Rodruin core farm. Samples were typically selected over nominal 1m intervals, but as determined by the logged lithologies. The core was half-cut by Aton staff at the onsite Rodruin sample preparation facility.

The split half-core samples were collected and bagged up in cloth bags, weighed and crushed to -4mm onsite, and split to a nominal c. 250-500g sample size. The coarse crushed reject samples are retained onsite at the Rodruin sample prep facility.

QAQC samples are inserted at a rate of approximately 1 certified reference material (or "standard" sample) every 30 samples, 1 blank sample every 15 samples, and 1 duplicate split sample every 15 samples.

The c. 250-500g dried, crushed and split samples were shipped to ALS Minerals sample preparation laboratory at Marsa Alam, Egypt where they were pulverised to a size fraction of better than 85% passing 75 microns. From this pulverised material a further sub-sample was split off with a nominal *c*. 50g size, which was shipped on to ALS Minerals at Rosia Montana, Romania for analysis.

Samples were analysed for gold by fire assay with an atomic absorption spectroscopy ("AAS") finish (analytical code Au-AA23), and for silver, copper, lead and zinc using an aqua regia digest followed by an AAS finish (analytical code AA45). Any high grade gold samples (>10 g/t Au) were re-analysed using analytical code Au-GRA21 (also fire assay, but with a gravimetric finish). Any high grade Ag and base metal samples (Ag >100 g/t, and Cu, Pb and Zn >10,000ppm or >1%) were re-analysed using the ore grade technique AA46 (also an aqua regia digest followed by an AAS finish).

### **About Aton Resources Inc.**

Aton Resources Inc. (AAN: TSX-V) is focused on its 100% owned Abu Marawat Concession ("Abu Marawat"), located in Egypt's Arabian-Nubian Shield, approximately 200 km north of Centamin's world-class Sukari gold mine. Aton has identified numerous gold and base metal exploration targets at Abu Marawat, including the Hamama deposit in the west, the Abu Marawat deposit in the northeast, and the advanced Rodruin exploration prospect in the south of the Concession. Two historic British gold mines are also located on the Concession at Sir Bakis and Semna. Aton has identified several distinct geological trends within Abu Marawat, which display potential for the development of a variety of styles of precious and base metal mineralisation. Abu Marawat is 447.7 km<sup>2</sup> in size and is located in an area of excellent infrastructure; a four-lane highway, a 220kV power line, and a water pipeline are in close proximity, as are the international airports at Hurghada and Luxor.

# **Qualified person**

The technical information contained in this News Release was prepared by Javier Orduña BSc (hons), MSc, MCSM, DIC, MAIG, SEG(M), Exploration Manager of Aton Resources Inc. Mr. Orduña is a qualified person (QP) under National Instrument 43-101 Standards of Disclosure for Mineral Projects.

For further information regarding Aton Resources Inc., please visit us at <a href="https://www.atonresources.com">www.atonresources.com</a> or contact:

TONNO VAHK

Interim CEO

Tel: +1 604 318 0390

Email: info@atonresources.com

# **Note Regarding Forward-Looking Statements**

Some of the statements contained in this release are forward-looking statements. Since forward-looking statements address future events and conditions; by their very nature they involve inherent risks and uncertainties. Actual results in each case could differ materially from those currently anticipated in such statements.

Neither TSX Venture Exchange nor its Regulation Services Provider (as that term is defined in policies of the TSX Venture Exchange) accepts responsibility for the adequacy or accuracy of this release.

Sample No.	From (m)	To (m)	Interval (m)	Au (g/t)	Ag (g/t)	Cu (ppm)	Pb (ppm	Zn (ppm)
AHA-37745	117.20	118.15	0.95	0.51	6.4	1650	361	59900
AHA-37746	118.15	119.70	1.55	4.51	27	6400	407	88100
AHA-37748	119.70	120.65	0.95	0.19	1.5	1040	19	12150
AHA-37749	120.65	121.50	0.85	1.54	11.6	5350	186	90700
AHA-37750	121.50	122.50	1.00	1.65	2.9	207	43	2380
AHA-37751	122.50	123.50	1.00	0.94	22.6	2920	185	23800
AHA-37752	123.50	124.50	1.00	1.92	5.9	844	75	6400
AHA-37753	124.50	125.50	1.00	2.13	10.9	2300	281	17700
AHA-37755	125.50	126.50	1.00	0.70	4.2	1300	94	6630
AHA-37756	126.50	127.50	1.00	0.31	3.4	1210	40	11950
AHA-37757	127.50	128.50	1.00	4.21	17.4	3080	101	37600
AHA-37758	128.50	129.50	1.00	0.67	4	431	41	6610
AHA-37759	129.50	130.50	1.00	0.24	1.2	43	34	448
AHA-37760	130.50	131.50	1.00	0.31	1.6	95	64	1855
AHA-37761	131.50	132.50	1.00	0.20	1.3	42	44	821
AHA-37763	132.50	133.50	1.00	1.51	4.3	183	131	14650
AHA-37764	133.50	134.50	1.00	0.30	11.2	954	63	8550
AHA-37765	134.50	135.30	0.80	0.50	22.4	1940	82	18650
AHA-37766	135.30	136.10	0.80	0.81	31.1	2730	273	47200
AHA-37767	136.10	137.10	1.00	0.32	5.5	396	58	6500
AHA-37769	137.10	138.10	1.00	0.20	3	202	30	3220
AHA-37770	138.10	139.10	1.00	12.6	15.3	4050	48	42700
AHA-37771	139.10	140.10	1.00	17.4	61.1	19550	368	120000
AHA-37772	140.10	141.10	1.00	113.0	710	21610	283	65000
AHA-37773	141.10	142.10	1.00	140.5	1105	10840	195	25000
AHA-37775	142.10	143.10	1.00	2.57	22.2	5440	47	9770
AHA-37776	143.10	144.10	1.00	0.34	11.2	3240	131	13050
AHA-37777	144.10	145.10	1.00	0.44	17.5	2120	74	7780
AHA-37778	145.10	146.00	0.90	0.35	7.7	1690	106	4340
AHA-37779	146.00	147.00	1.00	82.0	529	7860	355	43900
AHA-37780	147.00	148.00	1.00	20.9	113	6750	434	20500
AHA-37782	148.00	149.00	1.00	0.18	5.8	1320	65	3210
AHA-37783	149.00	150.00	1.00	0.25	4	568	52	1170
AHA-37784	150.00	151.00	1.00	0.38	6	696	74	4740
AHA-37785	151.00	152.00	1.00	2.12	23.3	2030	158	5410
AHA-37786	152.00	153.00	1.00	0.32	2	159	101	1490
AHA-37788	153.00	154.00	1.00	0.21	4	761	975	4830
AHA-37789	154.00	155.00	1.00	0.30	3.5	610	411	4140
AHA-37790	155.00	156.00	1.00	0.36	3.8	1110	88	1595
AHA-37791	156.00	157.00	1.00	0.36	1.6	107	90	855
AHA-37792	157.00	158.00	1.00	0.84	4.5	1090	40	1610
AHA-37793	158.00	159.00	1.00	0.39	1.3	194	21	428
AHA-37794	159.00	160.00	1.00	0.30	1.4	197	35	434
AHA-37795	160.00	161.00	1.00	0.21	1.2	178	48	487
AHA-37796	161.00	162.00	1.00	0.37	1.9	237	61	3240

Sample No.	From (m)	To (m)	Interval (m)	Au (g/t)	Ag (g/t)	Cu (ppm)	Pb (ppm	Zn (ppm)
AHA-37797	162.00	163.00	1.00	13.45	86.1	5140	278	44300
AHA-37799	163.00	164.00	1.00	4.29	26.6	3570	246	36700
AHA-37800	164.00	165.00	1.00	1.42	14.3	2540	281	53600
AHA-37801	165.00	166.00	1.00	1.51	15.7	2280	704	76200
AHA-37803	166.00	167.00	1.00	1.05	10.2	4120	358	54800
AHA-37804	167.00	168.00	1.00	0.86	6.9	1570	21	5300
AHA-37805	168.00	169.00	1.00	0.76	6.3	900	61	3970
AHA-37806	169.00	170.00	1.00	0.59	3.1	305	95	3100
AHA-37807	170.00	171.00	1.00	0.46	5.6	1120	47	5160
AHA-37808	171.00	172.00	1.00	2.92	33.1	8120	27	14200
AHA-37809	172.00	173.00	1.00	1.65	18.6	5560	102	8740
AHA-37810	173.00	174.00	1.00	0.72	8.6	2010	89	7450
AHA-37811	174.00	175.00	1.00	1.59	13.4	1245	51	17000
AHA-37812	175.00	176.00	1.00	2.83	27.1	2510	119	8320
AHA-37813	176.00	177.00	1.00	0.34	7.9	3300	27	1655
AHA-37815	177.00	178.00	1.00	0.35	7.3	2620	145	9700
AHA-37816	178.00	179.00	1.00	2.26	19.1	1615	67	20400
AHA-37817	179.00	180.00	1.00	0.20	2.7	474	16	3010
AHA-37818	180.00	181.00	1.00	2.65	27.5	3460	548	100500
AHA-37819	181.00	182.00	1.00	1.19	14.1	1335	184	17000
AHA-37821	182.00	183.00	1.00	3.46	37.1	6360	281	72000
AHA-37822	183.00	184.00	1.00	3.31	22.5	4560	277	46400
AHA-37823	184.00	185.00	1.00	1.50	16.3	3300	226	41000
AHA-37824	185.00	186.00	1.00	1.88	29.1	9060	885	137500
AHA-37825	186.00	187.00	1.00	1.21	17	4130	224	64600
AHA-37826	187.00	188.00	1.00	0.28	7	1825	15	3860
AHA-37828	188.00	189.00	1.00	0.15	4.3	1420	9	1210
AHA-37829	189.00	190.00	1.00	0.44	7.2	1680	16	12300
AHA-37830	190.00	191.00	1.00	1.64	19	5620	17	10500
AHA-37831	191.00	192.00	1.00	1.09	14.1	6340	105	24900
AHA-37833	192.00	193.00	1.00	2.86	25.3	4300	721	60400
AHA-37834	193.00	194.00	1.00	0.76	5.4	609	30	9640
AHA-37835	194.00	195.00	1.00	1.69	24.2	5590	4290	42300
AHA-37837	195.00	196.00	1.00	2.10	21.8	4420	416	28600
AHA-37839	196.00	197.00	1.00	1.99	16.5	3170	199	41100
AHA-37841	197.00	198.00	1.00	1.22	8.8	2080	31	4000
AHA-37842	198.00	199.00	1.00	0.85	8.3	4010	236	12650
AHA-37843	199.00	199.90	0.90	1.58	27.6	6090	3690	26600
AHA-37844	199.90	200.90	1.00	2.57	14.6	3300	225	42400
AHA-37845	200.90	202.00	1.10	1.13	14.8	5120	1015	10700
AHA-37846	202.00	203.00	1.00	13.00	116	7920	160	37700
AHA-37848	203.00	204.00	1.00	0.56	11.9	3570	104	17250
AHA-37849	204.00	205.00	1.00	0.30	3.4	694	92	3300
AHA-37850	205.00	205.80	0.80	2.31	44.4	1430	56	16100